The Greenlawn Veterans Map Project

The Greenlawn Veterans Map Project was conceived and mentored by Calantha Sears as an aid to insure that the War Medallions and Flags are placed at the correct graves so that all Nahant Veterans are honored every Memorial Day. The Medallions are removed periodically due to cemetery lawn care and maintenance and often are misplaced or lost in the course of managing the cemetery grounds.

Producing a color-coded map of Nahant Veterans graves was the focus of several Nahant Boy Scout Troop 50 Eagle Projects. Initially begun by Rod Claussen (Eagle Scout 1992) the project was continued by Brian Baranek-Olmstead (Eagle Scout 1996), Colin Roy (Eagle Scout 2004) and finally Ted Maroney (Eagle Scout 2008). With the help and support of members of Troop 50, the scouts researched the veterans using records provided by the Town Hall, a Veterans Report from 1999, an updated 2008 Veterans Roster supplied by Mike Kairevich and verification offered by friends and family members. Based on the collected data and rough sketches generated by Troop 50 scouts, the maps were produced by Alice Volk-Roy and are updated annually from Town Hall lists, newspaper or on-line obituaries and oral testimony of family members.

In order to maintain the accuracy of this list and resulting mapping, notification of any corrections or additions are welcome at **roysofnahant@gmail.com**.

The Greenlawn Cemetery map reproduced in this project is copied from the Key Plan to Veterans' Grave Sites in Greenlawn Cemetery by Ryan Engineering Corp. March 29, 1996.

Table of Contents

Introduction - Page 1

Veterans War Designation Key - Page 3

Greenlawn Cemetery Map - Page 4

Block A - Pages 5 through 17

Block B - Pages 18 through 20

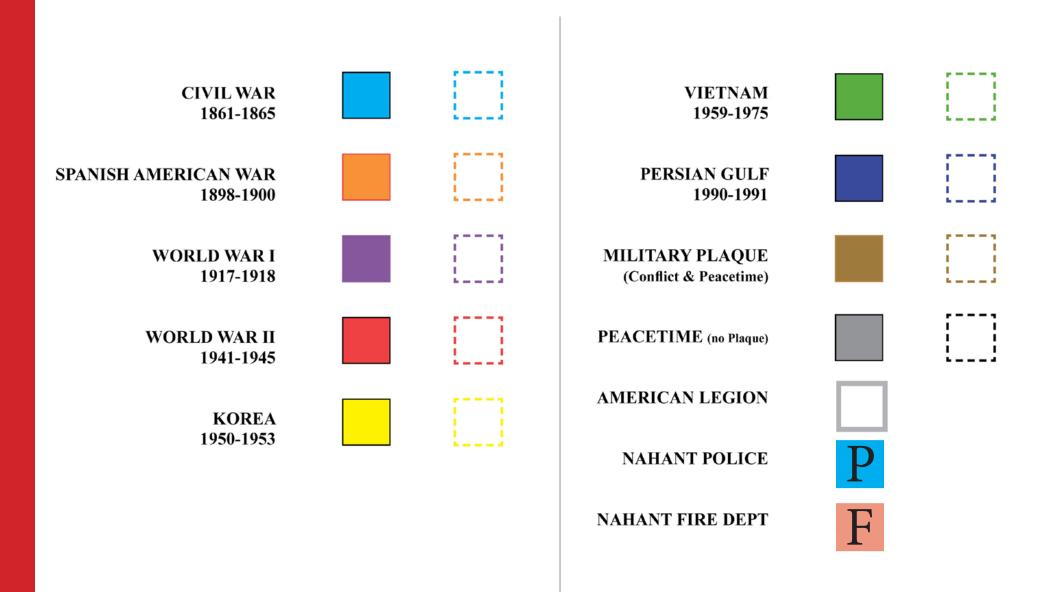
Block C - Pages 21 through 22

Block D - Pages 23 through 24

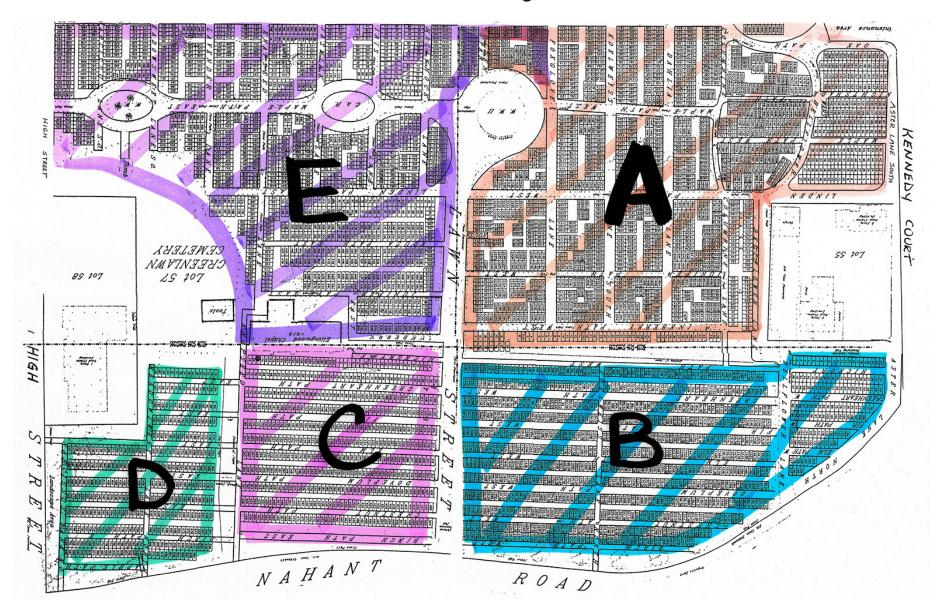
Block E - Pages 25 through 37

Veterans War Key

Dashed line indicates unmarked grave or removed stone

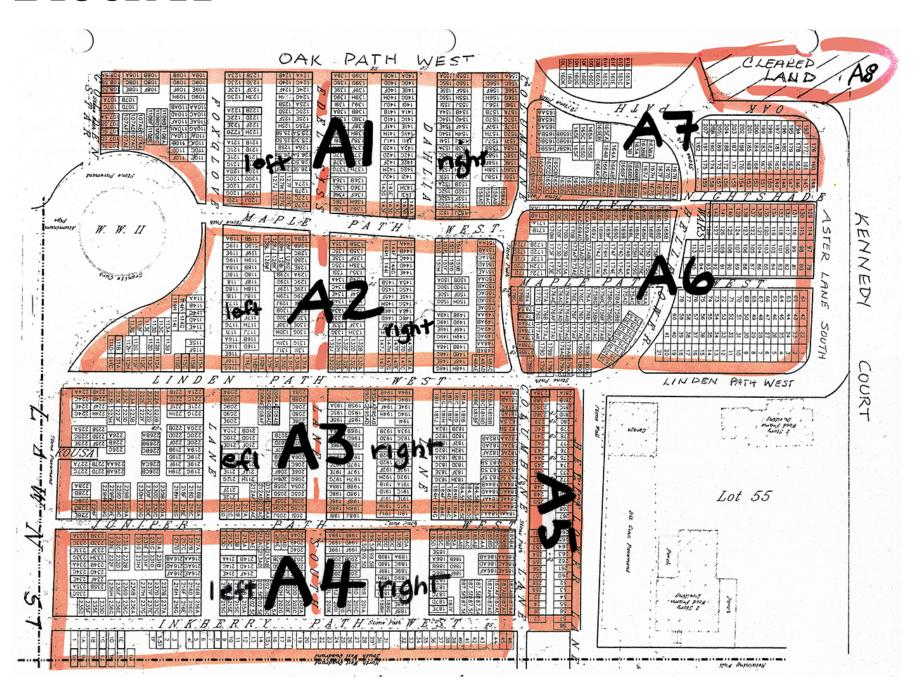


Greenlawn Cemetery

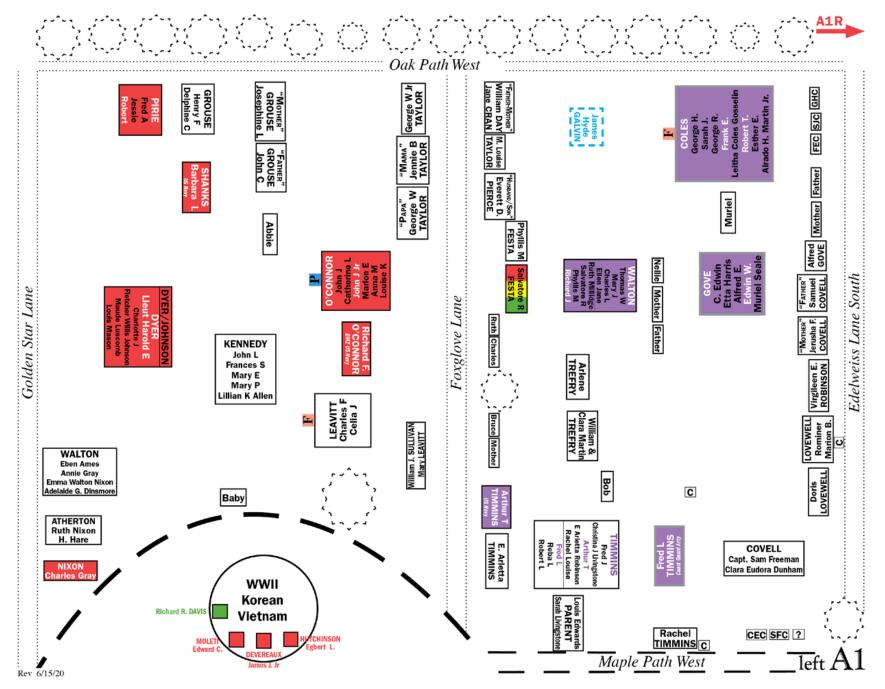


TO ORIENT MAPS FROM ANYWHERE IN THE CEMETERY:

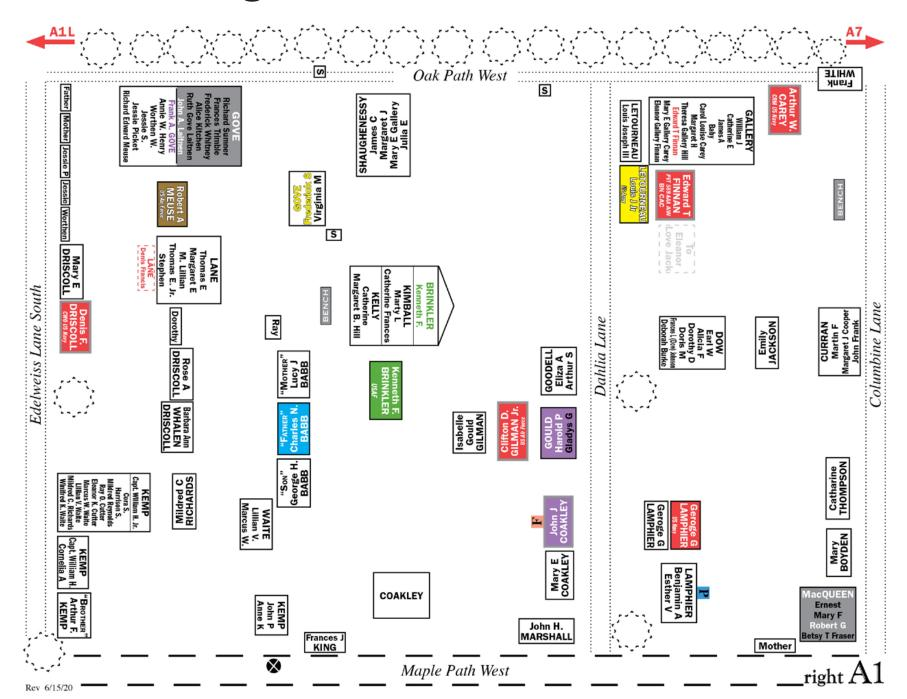
Stand with your back to Nahant Road and face towards the fence that forms the boundary between Greenlawn Cemetery and Sunset Road (southwest). Position the maps so that the Index Number is situated in the lower right-hand corner.



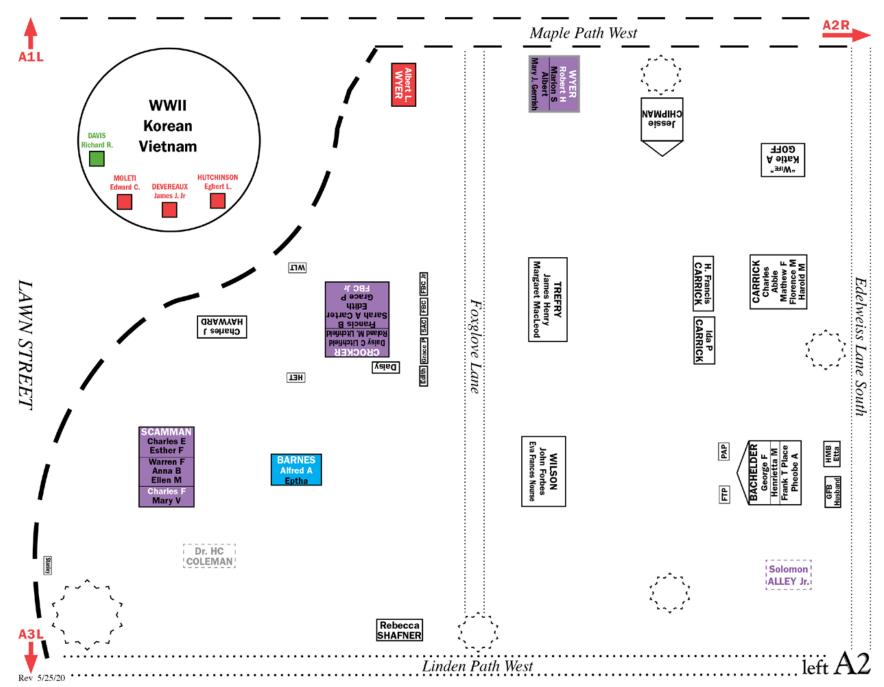
Block A1 - Left



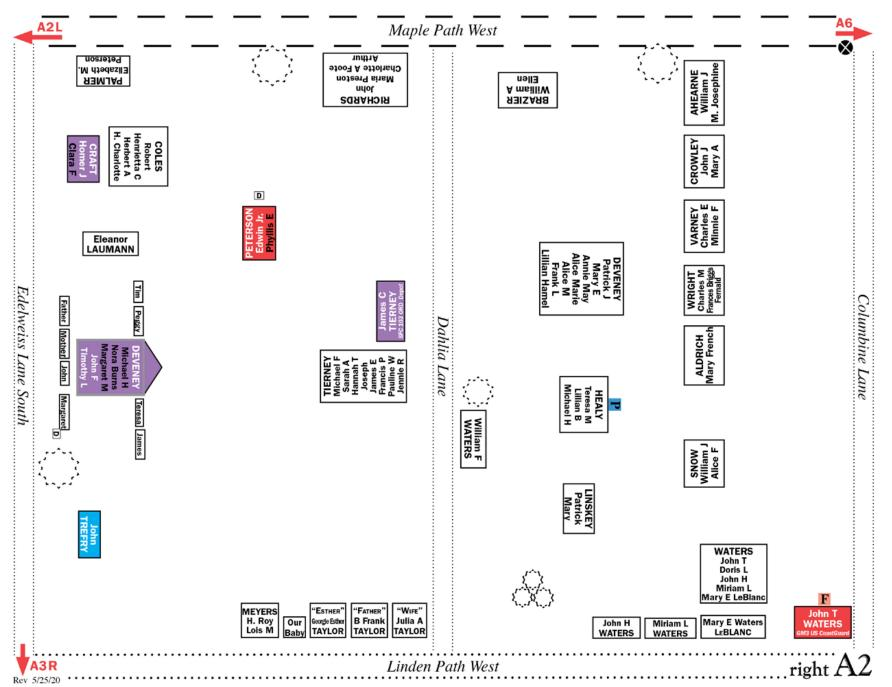
Block A1 - Right



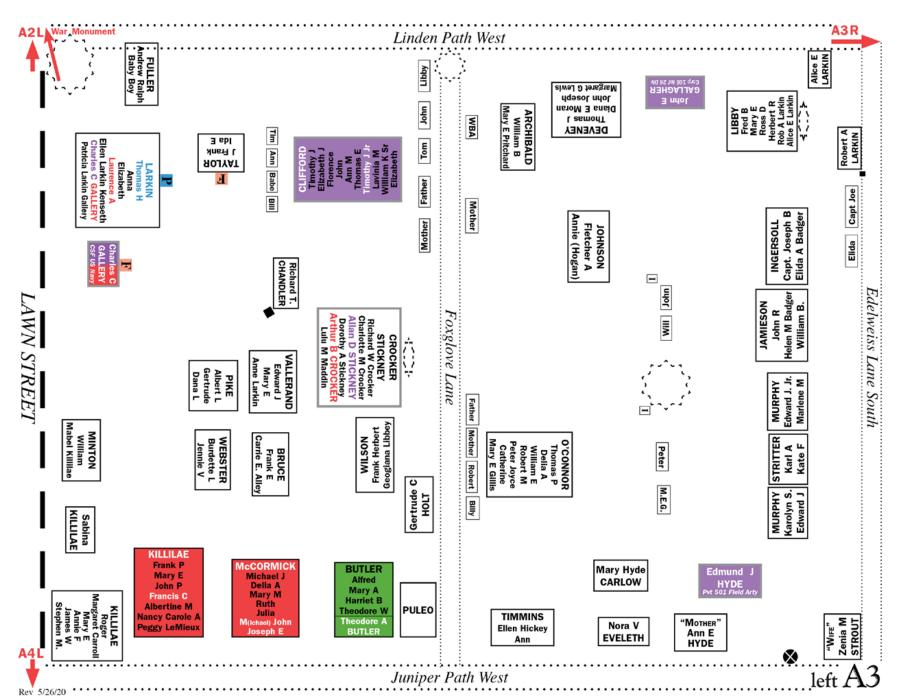
Block A2 - Left



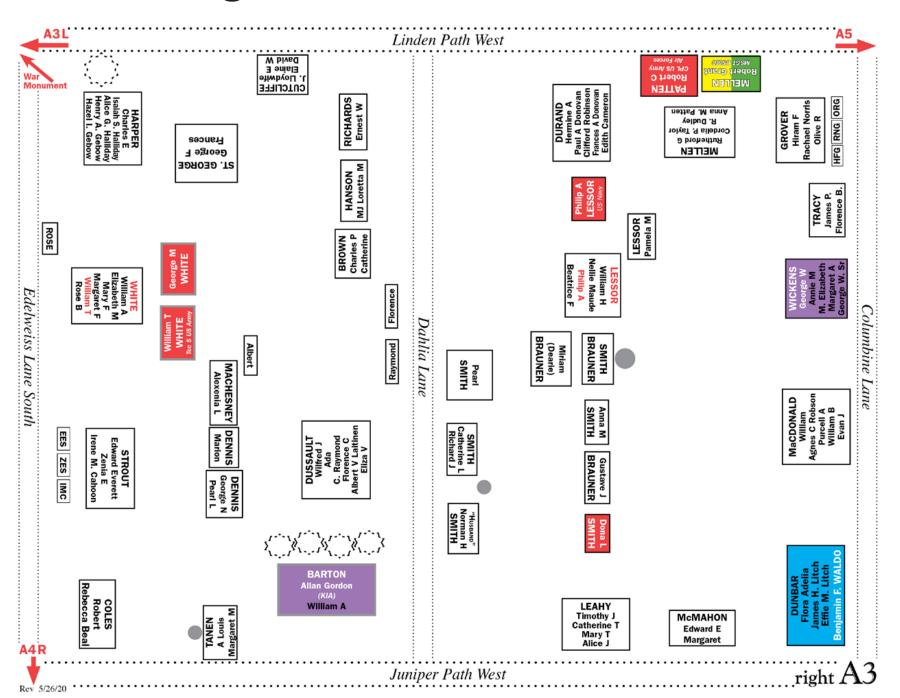
Block A2 - Right



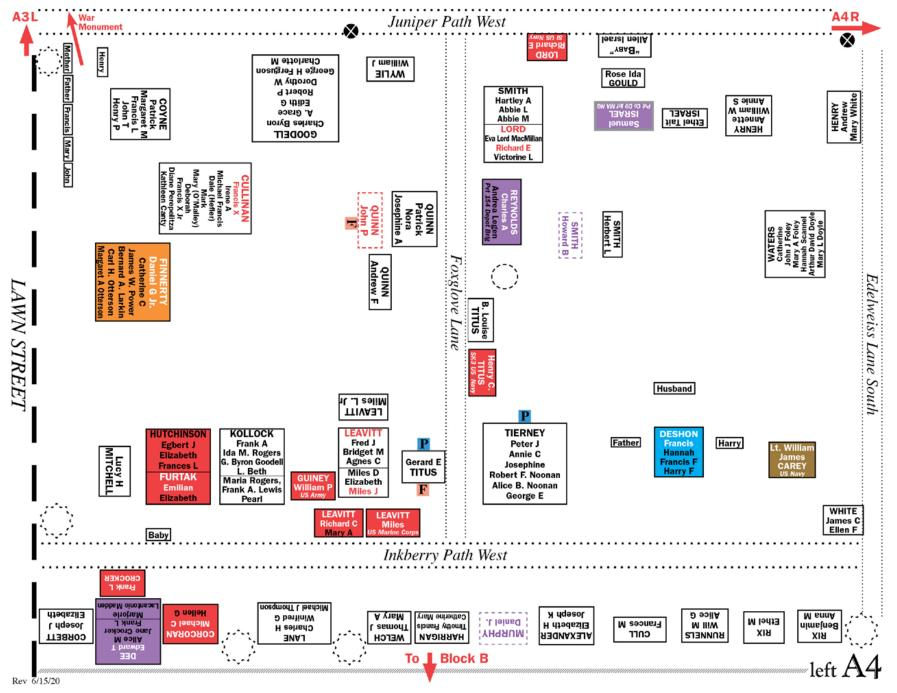
Block A3 - Left



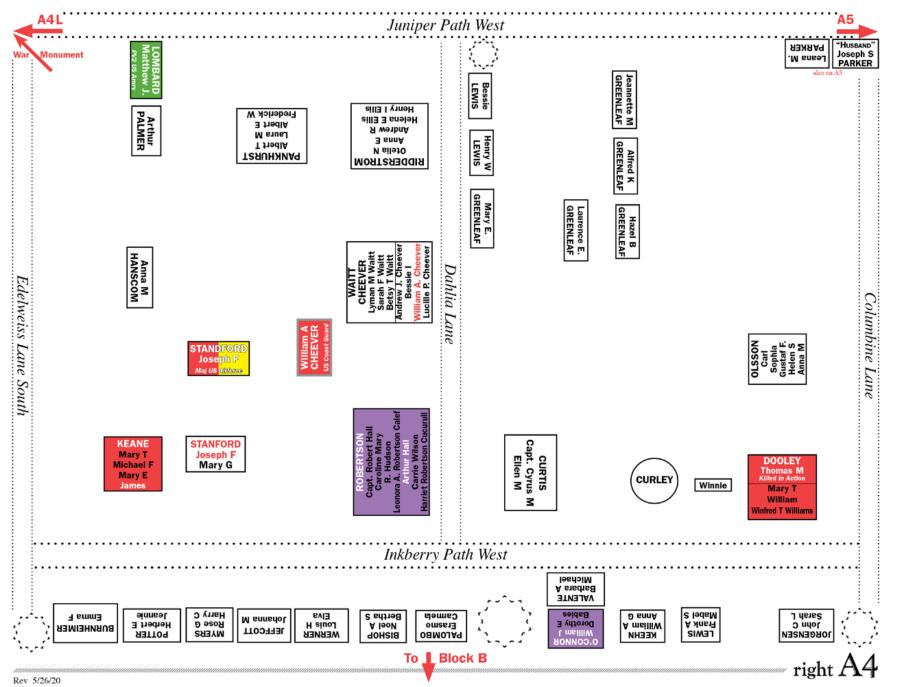
Block A3 - Right

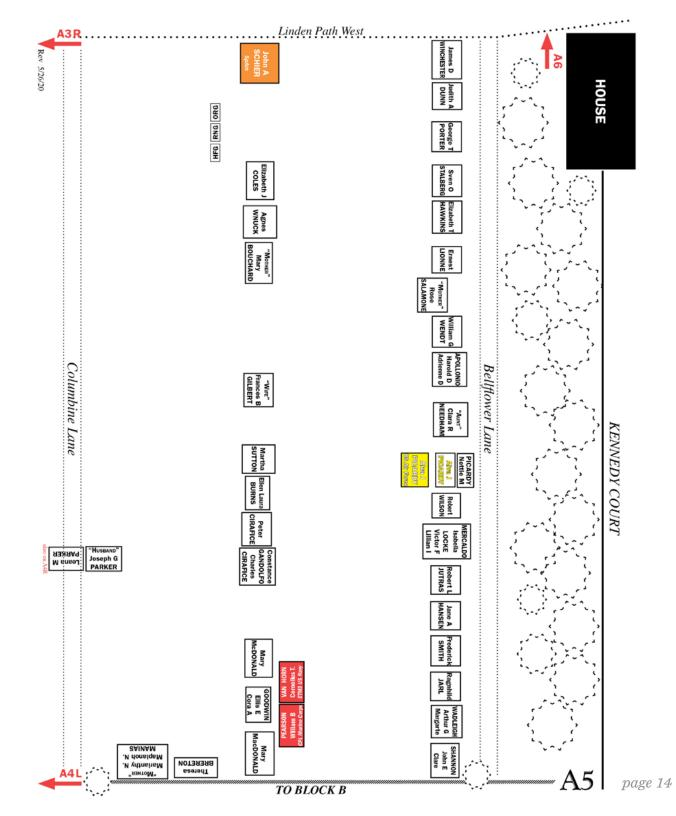


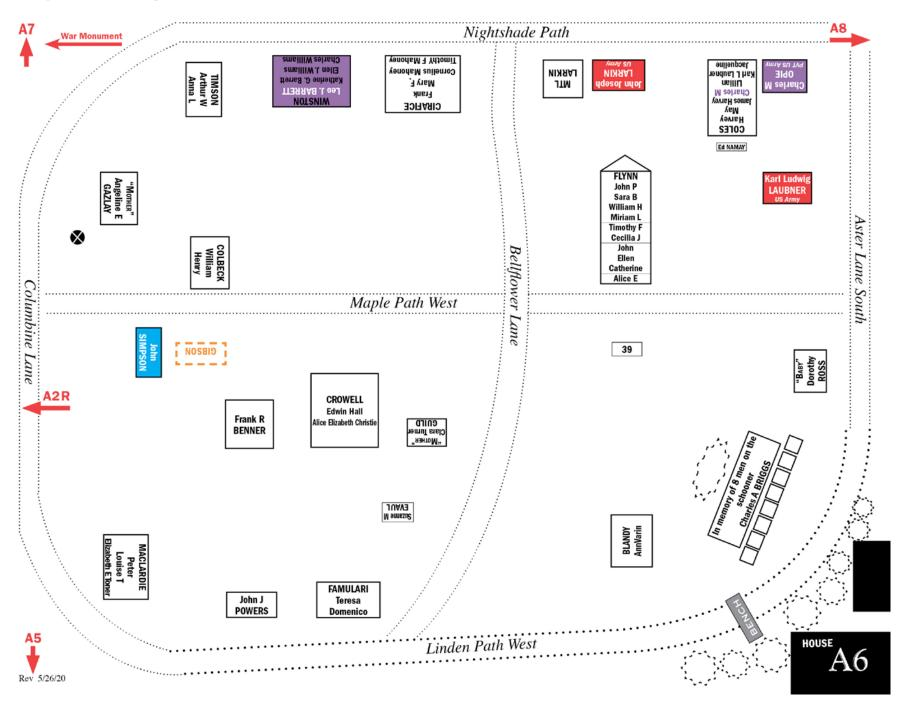
Block A4 - Left

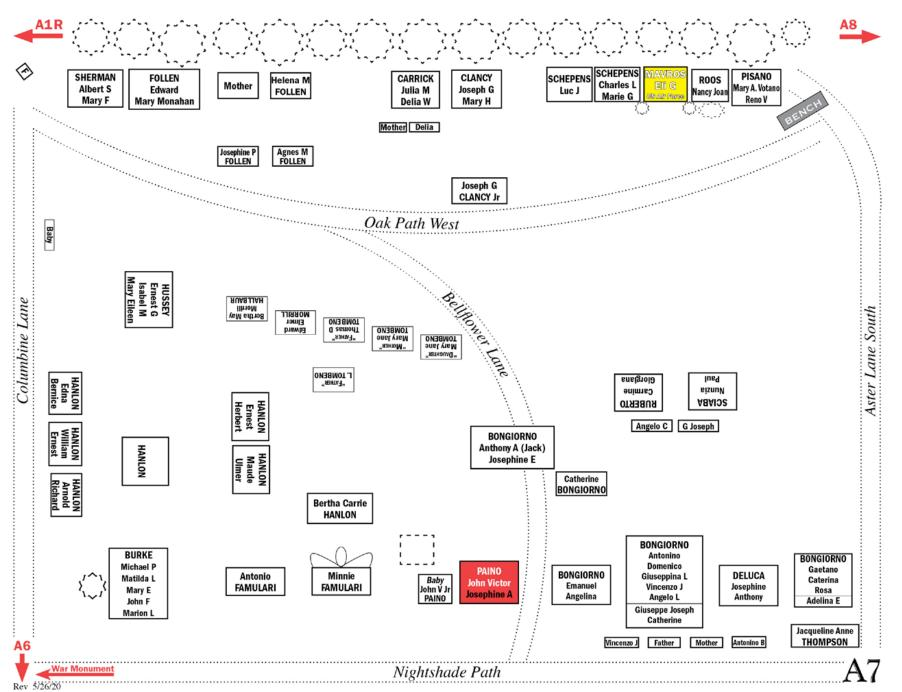


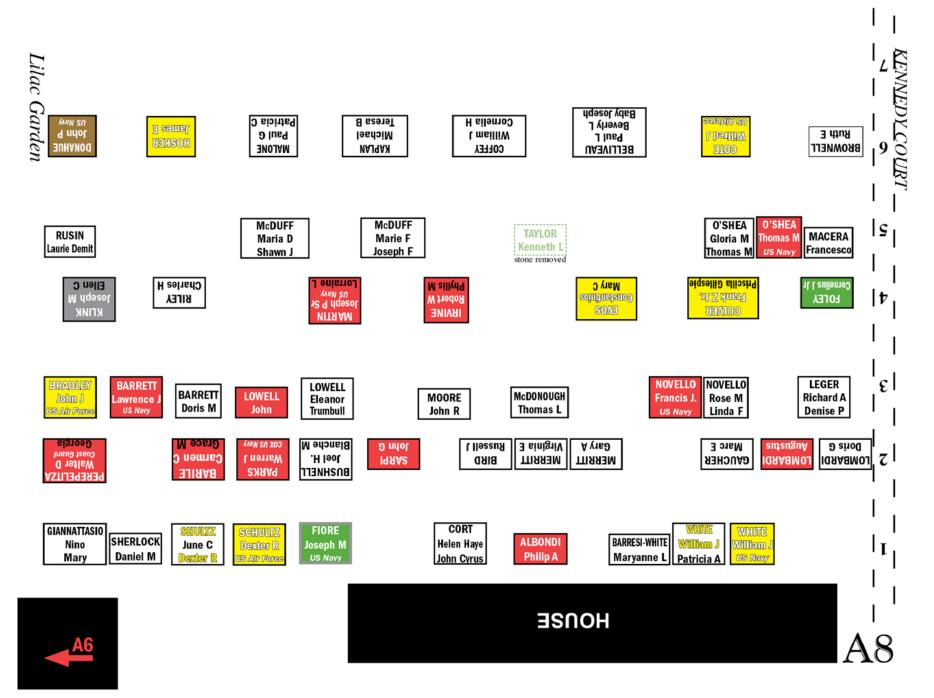
Block A4 - Right



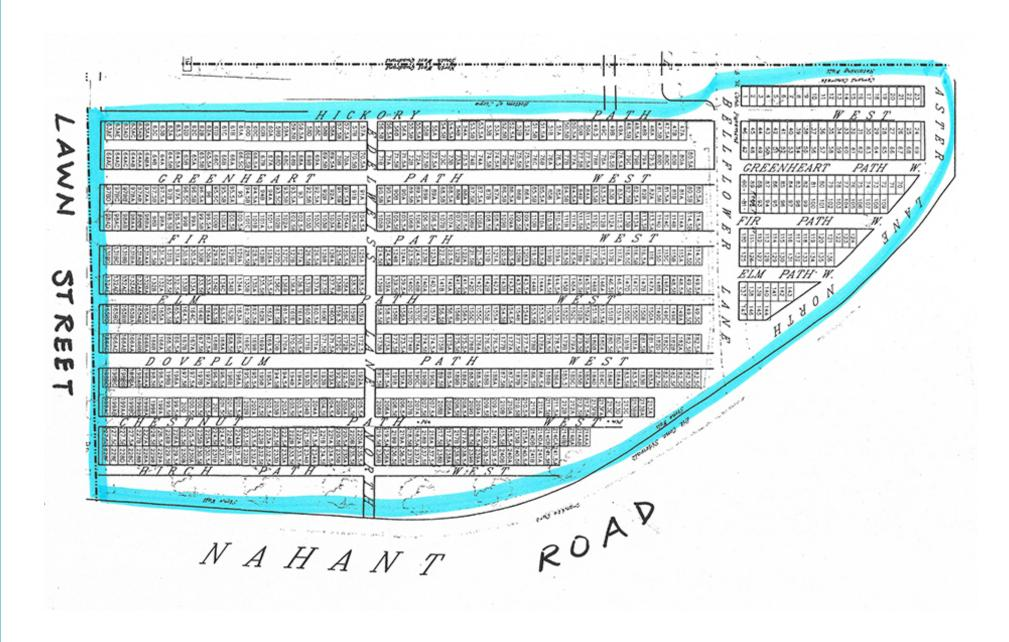




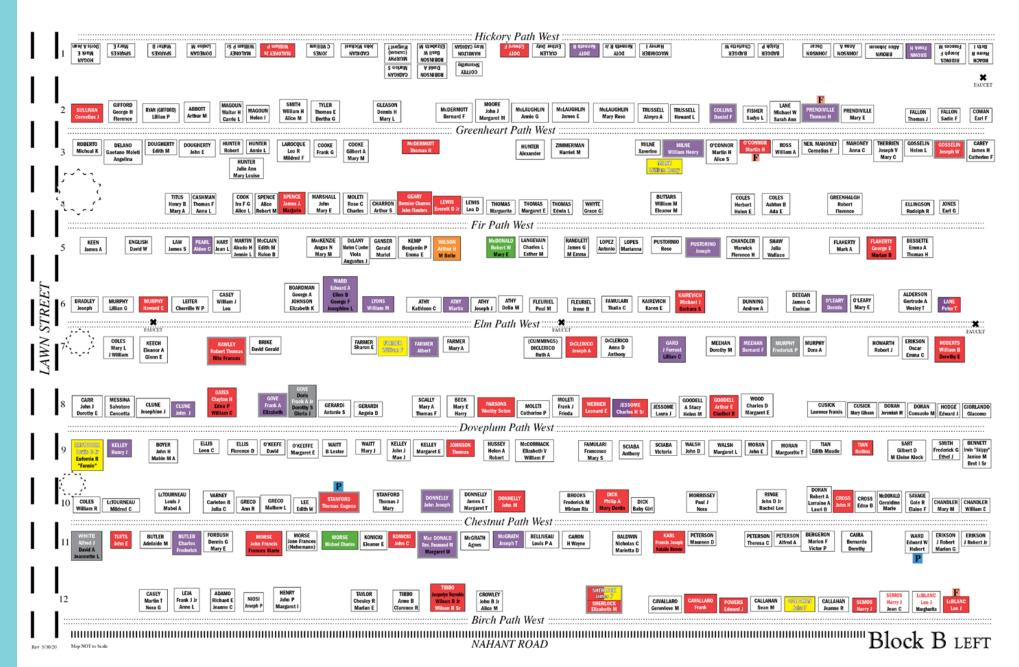




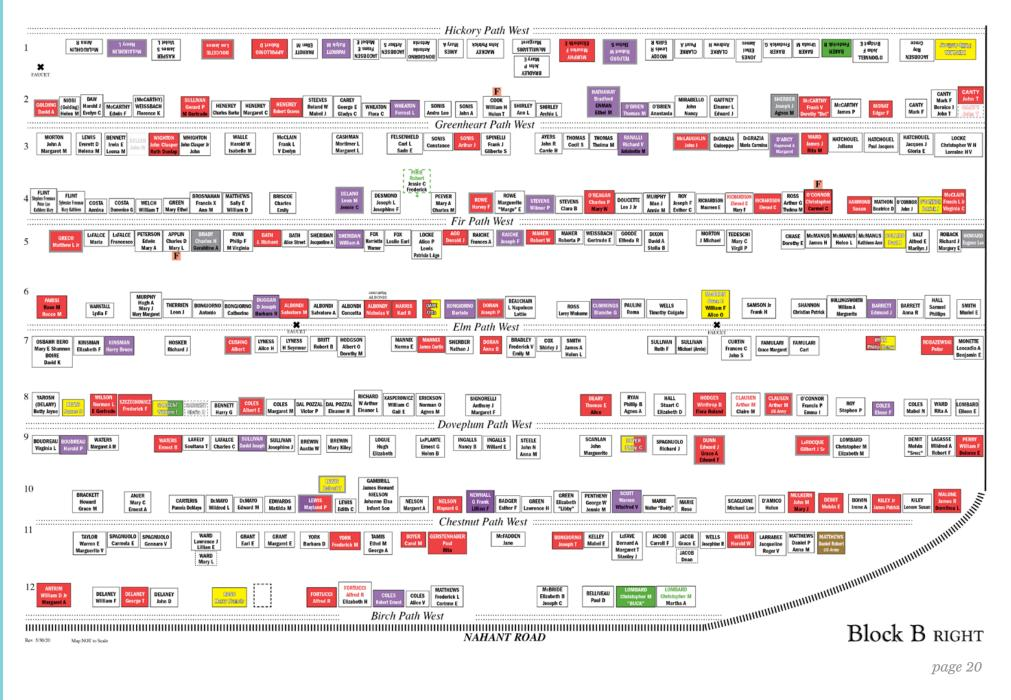
Block B




Block B - Left



Block B - Right



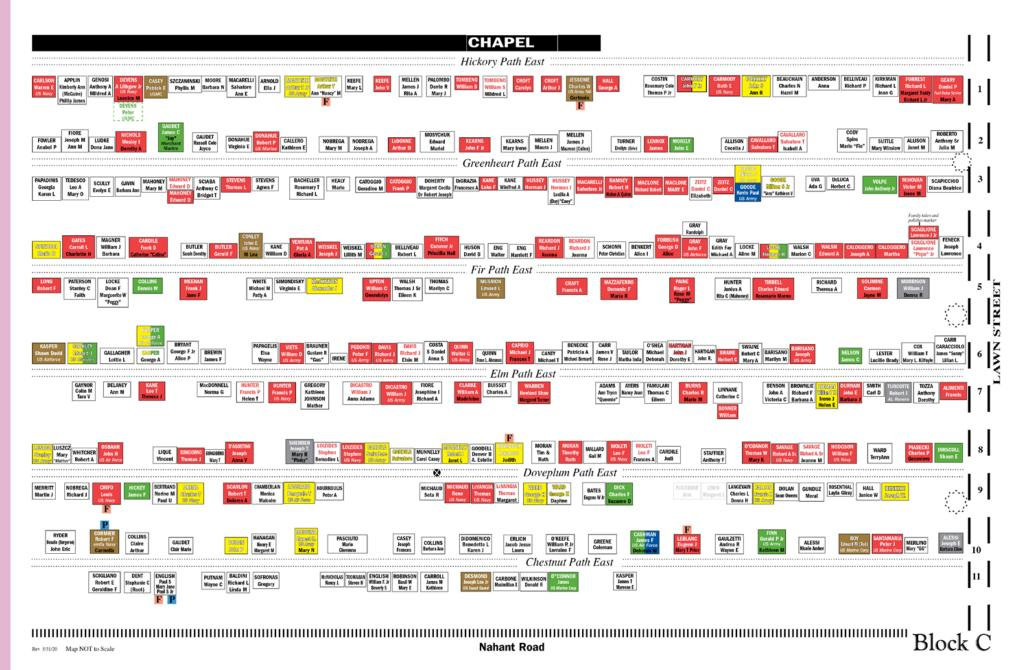
Block C



NAHANT ROAD

73 m M

Block C

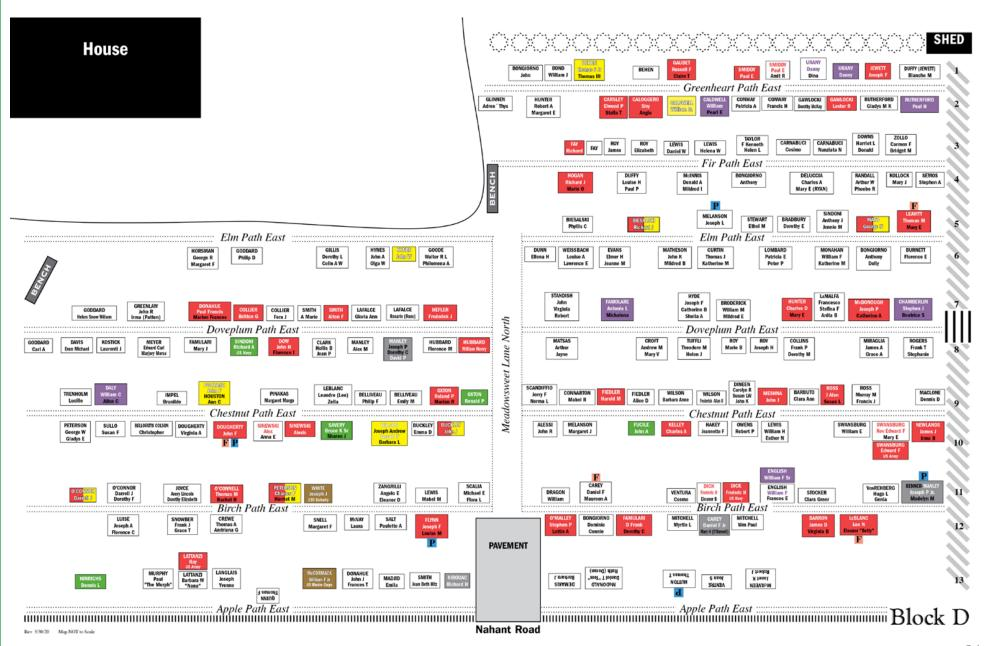


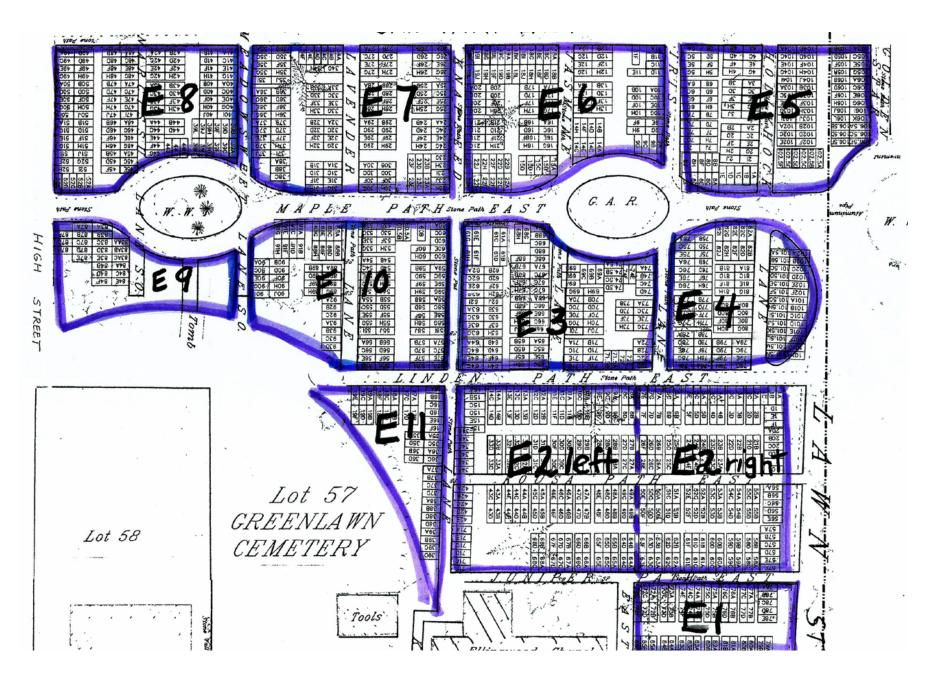
page 22

Block D



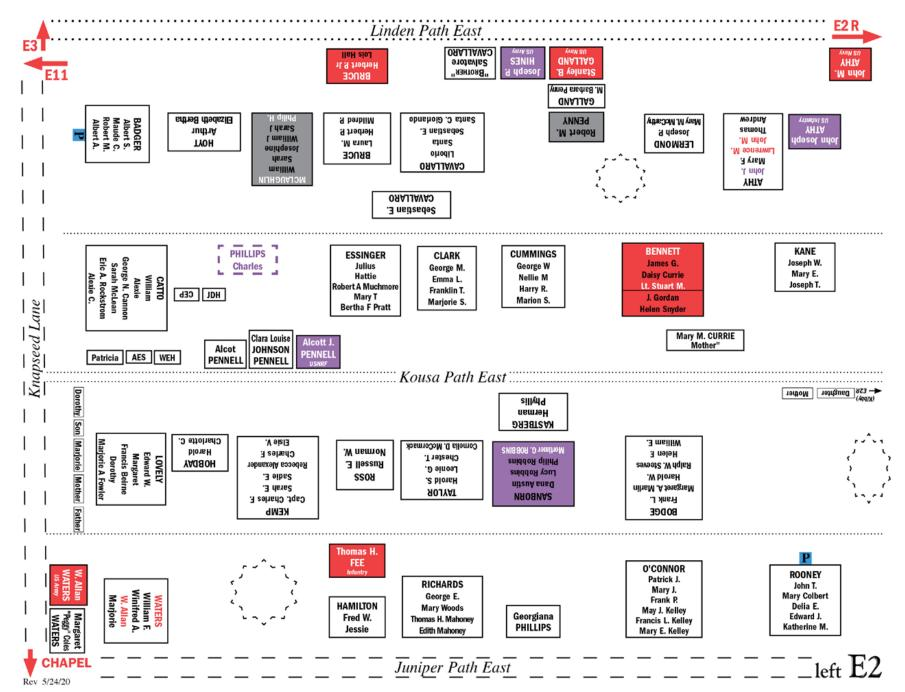
Block D



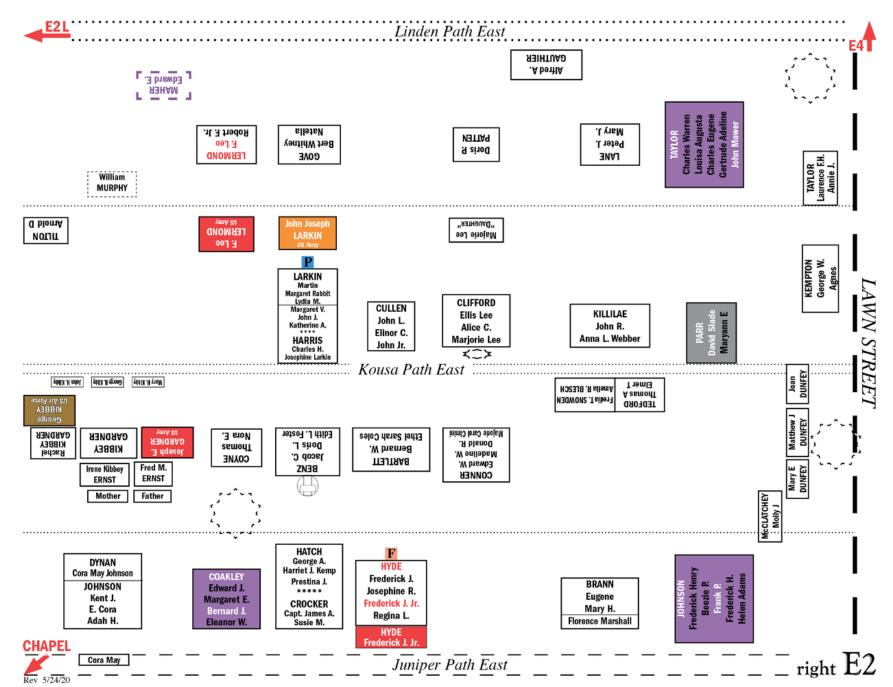


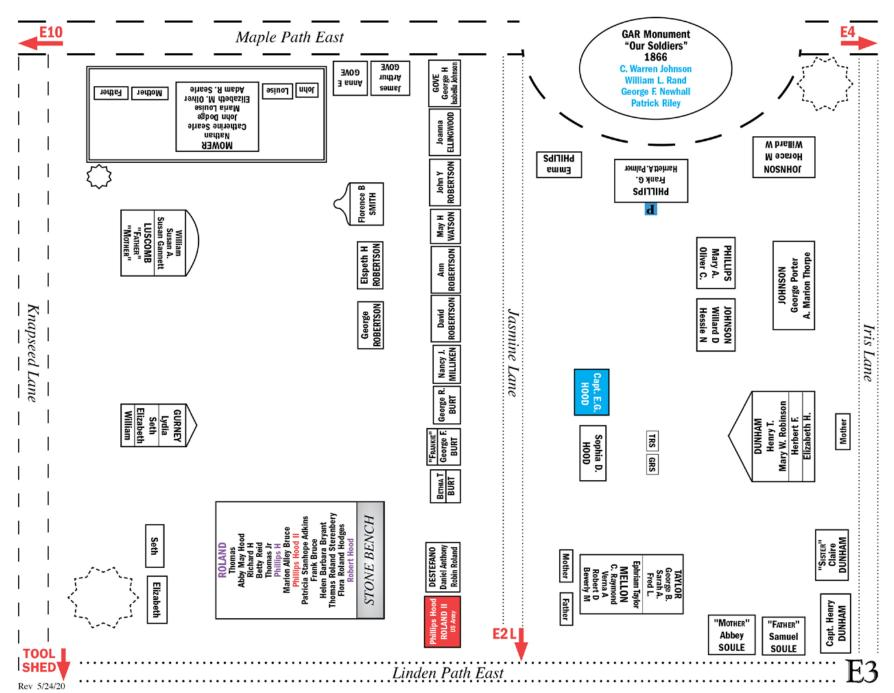
LAWN STREET

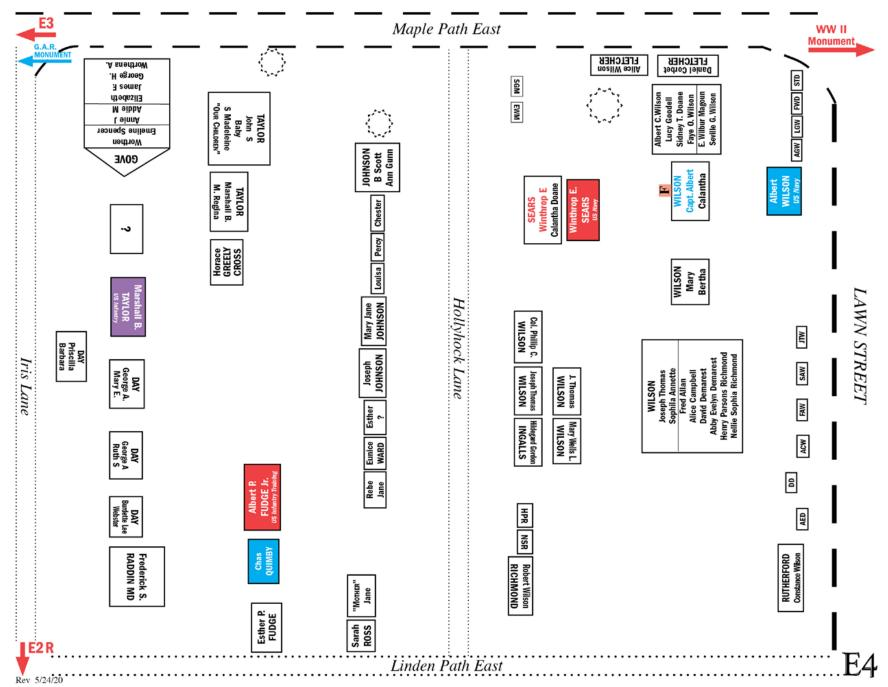
Block E2 - Left

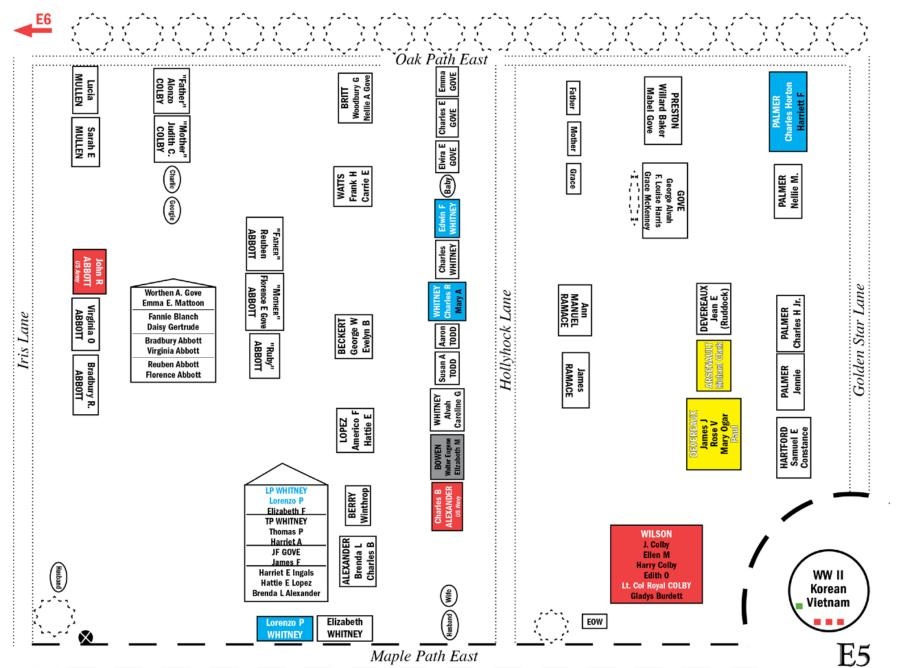


Block E2 - Right









Rev 5/24/20

